
100 Morgan Street, New Orleans, LA, 70114

The first enslaved Africans arrive in what would later become known as Algiers Point, where they were processed before being sold to owners in New Orleans and the surrounding area. This marked the beginning of New Orleans' pivotal role in the trans-Atlantic slave trade.

The first regularly scheduled ferry service between Canal Street and Algiers was established in 1827.



1920

1978

1819-1842

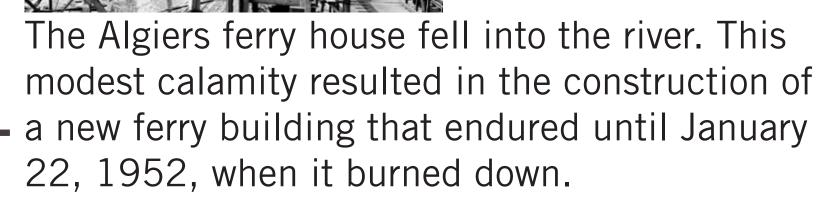
TIMELINE


1723

1827

Image: State of the state

Algiers Point was a place dominated by shipbuilding or ship repair.








The Greater New Orleans Bridge opened (later the Crescent City Connection).

A few citizens fought and won the battle for keeping a ferry between the foot of Morgan Street and Canal Street.

Construction crews work on a new Algiers Point ferry terminal, starting in 1979, to serve the Canal Street crossing.

The as-built drawings are prepared by Barnard and Thomas Engineering, Inc; Gulf Marine Design; Stoffle Mitchell Associates, Architects for the Ferry Improvement Program Phase 1 Algiers Terminal.




Second Span of the Greater New Orleans Bridge opened.

New landing added on the Algiers side of ferry run.

The Algiers Point-Canal Street ferry is used mostly by pedestrians. About 1.43 million people crossed the river from those points and 471,466 vehicles used the ferry in 1988. 1980

Algiers Point is placed on the National Register of Historic Places.





The terminal is part of a \$27 million dollar ferry improvement program by the Mississippi River Bridge Authority. Ferry Terminal Opened.

Vehicles will be able to cross the river at the Algiers-Canal Street landing beginning June 16,1980.



The state cut back the ferry schedule severely after Katrina. The Friends of the Ferry fought for the restoration of service levels.



Now

1994

2005

Algiers Point designated a local Historic District.

The New Orleans ferry system has the fourth highest ridership of any ferry system in the U.S.

• More than 2 million passenger trips are made on the Canal Street ferry annually (data from 2009).

The only ferry systems with higher ridership are the Washington State Ferries, and the ferries in New York City.







100 Morgan Street, New Orleans, LA, 70114

AERIAL VIEW FROM ABOVE












100 Morgan Street, New Orleans, LA, 70114

1. AERIAL VIEW LOOKING UPRIVER



2. AERIAL VIEW LOOKING AT THE FRENCH QUARTER









100 Morgan Street, New Orleans, LA, 70114

3. AERIAL VIEW LOOKING DOWNRIVER



4. AERIAL VIEW LOOKING AT ALGIERS







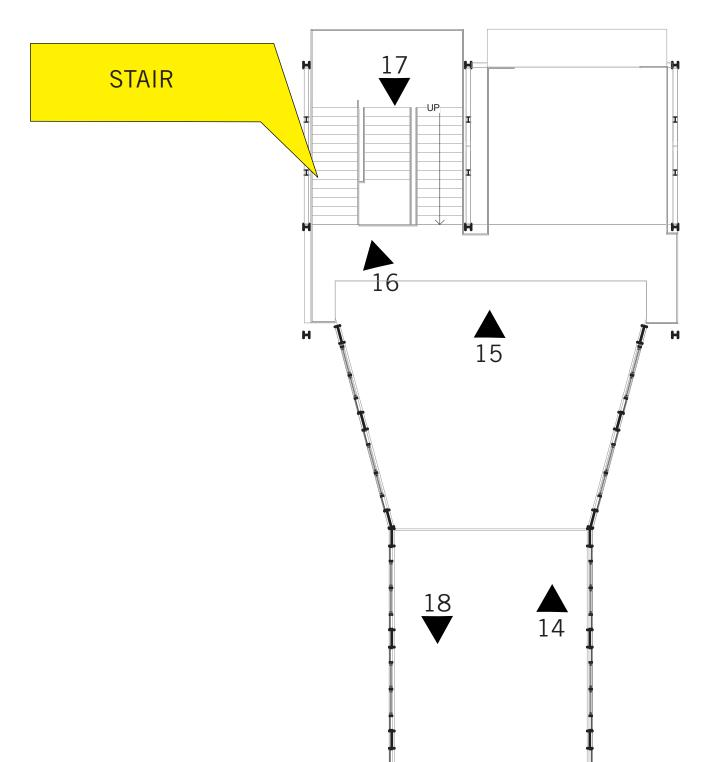


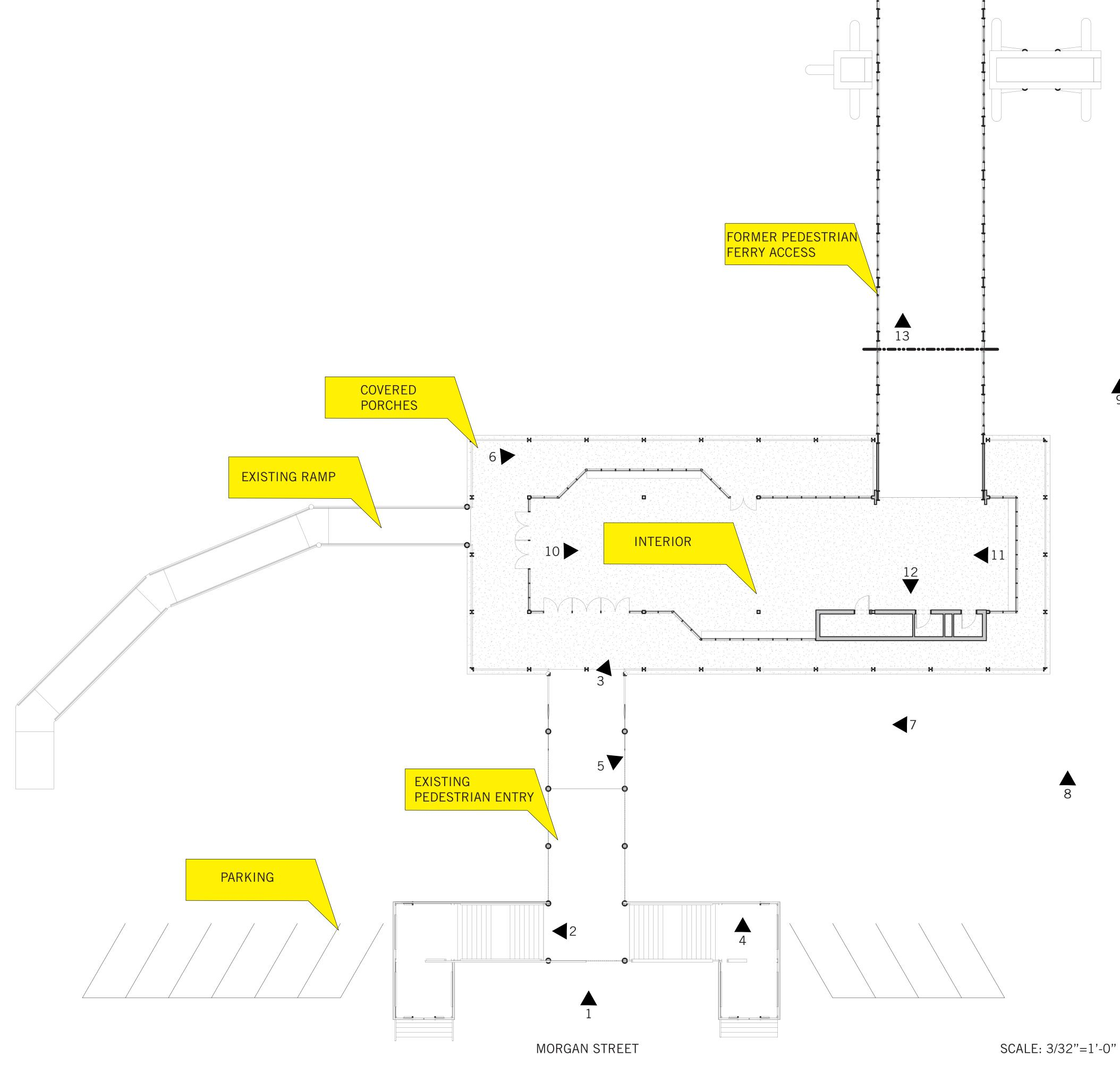
100 Morgan Street, New Orleans, LA, 70114

EXISTING FLOOR PLAN



MISSISSIPPI RIVER












100 Morgan Street, New Orleans, LA, 70114

EXTERIOR PHOTOS






























100 Morgan Street, New Orleans, LA, 70114

INTERIOR PHOTOS



















100 Morgan Street, New Orleans, LA, 70114

EXISTING FLOOR PLAN



MISSISSIPPI RIVER












100 Morgan Street, New Orleans, LA, 70114

EXTERIOR PHOTOS





























100 Morgan Street, New Orleans, LA, 70114

INTERIOR PHOTOS

